Weekly Stats and Maps

May 8 - May 14, 2025



Coeur d'Alene Police

3818 N. Schreiber Way, Coeur d'Alene, ID 83815

Submitted May 15, 2025, by: Crime Analysis



CDAPD Crime Analysis: COMPSTAT PART 1 CRIMES COMPARISON

Coeur d'Alene Police: Part 1 Crimes - 28 Day Analysis												
OFFENSE	Normal Weekly	CURRENT 28 DAYS			PRIOR 28 DAYS				28 Day Total			
Week Beginning:	Range	5/8	5/1	4/24	4/17	TOTAL	4/10	4/3	3/27	3/20	TOTAL	TOTAL % Change
Aggravated Assault	0-3	0	0	2	2	4	1	0	0	1	2	100%
Arson	0-0	0	0	0	0	0	0	0	0	0	0	0%
Auto Burglary	0-8	0	2	0	0	2	6	0	3	1	10	-80%
Burglary - Non Resid	0-1	0	0	0	0	0	0	0	0	0	0	0%
Burglary - Resid	0-2	0	0	0	0	0	2	0	0	0	2	-100%
Rape	0-1	0	0	0	0	0	0	0	3	1	4	-100%
Homicide	0-0	0	0	0	0	0	0	0	0	0	0	0%
Robbery - Commercial	0-0	0	0	0	0	0	0	0	0	0	0	0%
Robbery - Person	0-0	0	0	0	1	1	0	0	0	0	0	0%
Theft	4-10	3	2	6	6	17	2	4	6	3	15	13%
Vehicle Theft	0-1	0	1	1	0	2	1	0	0	0	1	100%
TOTAL	9-22	3	5	9	9	26	12	4	12	6	34	-24%

These statistics are preliminary counts of the original police incident reports and may vary from the final UCR (Uniform Crime Reporting) statistics published by the FBI.

Theft (3): 2101 N St. Michelle Dr (Woodland Middle School): A student's scooter was stolen by another student and later returned to the owner.

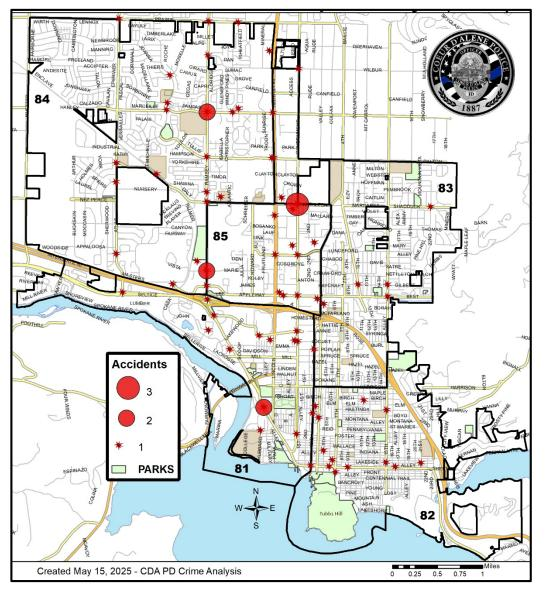
2003 N Kootenai Health Way – An elderly patient stole an oxygen tank from the hospital.

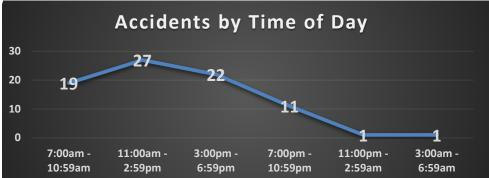
506 W Appleway Ave. (Best Western) - Garden tools were stolen. NFI

22 Incidents Closed by Arrest and 2 by Protective Custody						
Possession Controlled Substance – 7	Warrants Served – 4					
Domestic Violence Related – 3	Disorderly Conduct – 2	Eluding – 1				

Coeur d' Alene Police Part One Crimes: April 17 - May 14, 2025 (4 Weeks) HOPE 84 MARCEILLE ACEWOOD GRETA ROGER WEBSTER HOFFMAN SHAWNA 83 NURSERY CANYON 85 WOODSIDE ALLEY MAPLEWOOD MARINA **Part One Crimes** AGGRAVATED ASSAULT (4) BURGLARY - VEHICLE (2) TRADITIONAL LARCENY - SHOPLIFTING (9) SLEEPY T LARCENY - ALL OTHER (8) **W** MOTOR VEHICLE THEFT (2) ROBBERY (1) Density of Officer Initiated Activity Incidents / Boundary □ 0 to 11 12 to 27 LOST MOUNTAIN 28 to 74 75 to 144 Tubbs Hill 82 145 to 229 PARKS

Coeur d'Alene Police Accidents: April 17 – May 14, 2025 (4 Weeks) With Temporal Heat Index (Time of Day / Day of Week)

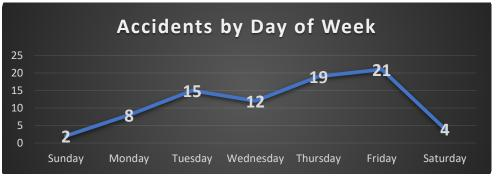




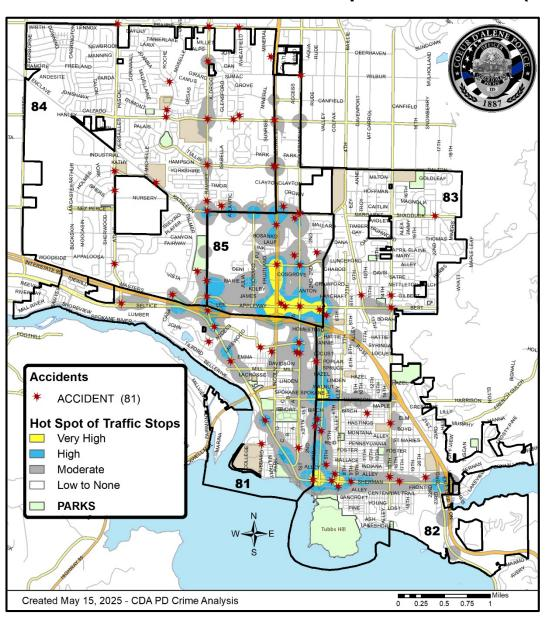
	Sun	Mon	Tue	Wed	Thu	Fri	Sat	Total
06	0	0	1	0	0	0	0	1
07	0	2	1	0	1	0	0	4
08	0	0	1	1	2	1	0	5
09	1	0	0	0	0	0	0	1
10	0	2	2	1	2	1	1	9
11	0	0	0	3	1	4	0	8
12	0	1	1	0	1	2	1	6
13	0	2	2	0	0	3	0	7
14	0	0	0	1	2	2	1	6
15	0	0	1	1	2	2	0	6
16	1	1	0	0	1	3	0	6
17	0	0	3	1	2	1	0	7
18	0	0	0	0	2	0	1	3
19	0	0	0	1	1	0	0	2
20	0	0	2	0	1	1	0	4
21	0	0	1	3	0	1	0	5
23	0	0	0	0	1	0	0	1
Total	2	8	15	12	19	21	4	81

Multiple Accident Intersections / Locations

- N. Government Way & E. Kathleen Ave. (3)
 - NW Blvd & W. Hubbard Ave. (2)
 - N. Ramsey Rd. & W. Hanley Ave. (2)
 - N. Ramsey Rd. & W. Marie Ave. (2)



Coeur d'Alene Police Traffic Stops / Accidents: April 17 – May 14, 2025 (4 Weeks) With Temporal Heat Index (Time of Day / Day of Week)





	Sun	Mon	Tue	Wed	Thu	Fri	Sat	Total
00	9	5	3	12	12	4	9	54
01	8	4	5	3	5	4	9	38
02	3	0	0	0	0	2	4	9
04	2	0	2	0	0	0	0	4
06	1	0	3	1	1	3	0	9
07	2	4	3	4	11	7	4	35
08	4	4	11	1	7	12	3	42
09	7	5	8	6	12	14	4	56
10	6	6	13	6	4	12	3	50
11	5	7	5	12	5	8	2	44
12	6	6	3	8	7	7	19	56
13	5	1	11	14	4	6	18	59
14	6	2	10	10	8	11	8	55
15	3	3	3	1	4	6	3	23
16	0	1	5	8	2	4	4	24
17	4	0	4	4	8	10	10	40
18	3	5	11	7	9	15	13	63
19	3	3	18	16	5	12	2	59
20	6	8	10	10	10	7	11	62
21	5	9	13	8	13	12	26	86
22	16	18	16	8	15	11	13	97
23	11	4	21	6	13	9	11	75
Total	115	95	178	145	155	176	176	1,040

